Appendix 1.

	Table A1.1. Actors' Full Names
ID	FULL NAME
1	Adams County (IN) Soil and Water Conservation District
2	Allen County (IN) Soil and Water Conservation District
3	Allen County (OH) Soil and Water Conservation District
4	Agricultural Research Service (of USDA)
5	Auglaize County Soil and Water Conservation District
6	Bean/Tiffin Watershed Coalition
7	Black Swamp Conservancy
8	Blanchard River Watershed Partnership
9	City of Defiance
10	City of Findlay
11	City of Toledo
12	City of Ft. Wayne
13	Conservation Action Project
15	Defiance County Soil and Water Conservation District
16	Dekalb County (IN) Soil and Water Conservation District
17	Department of Environmental Quality (Michigan)
18	Division of Drinking and Ground Water (Ohio)
19	Division of Surface Water (Ohio)
20	Farm Service Agency (USDA)
22	Friends of Cedar Creek
23	Fulton Soil and Water Conservation District
24	Great Lakes Commission
25	Great Lakes Information Network
26	Great Lakes Observing System
30	Hancock County Soil and Water Conservation District
31	Hardin County Soil and Water Conservation District
32	Heidelberg University
34	Henry County Soil and Water Conservation District
35	Hillsdale (MI) Conservation District
36	Hoosier Riverwatch
37	Indiana Department of Environmental Management
39	Indiana Natural Resources Commission
42	Lenawee (MI) Conservation District
43	Lucas Soil and Water Conservation District
45	Maumee River Basin Partnership of Local Governments
48	Mercer County Soil and Water Conservation District
49	Metroparks of the Toledo Area

49 Metroparks of the Toledo Area

- 50 Michigan Association of Conservation Districts
- National Center for Water Quality Research -- Heidelberg
- 52 University
- 53 National Oceanic and Atmospheric Administration
- 54 Natural Resources Conservation Service
- 55 Noble County (IN) Soil and Water Conservation District
- 58 Ohio Department of Natural Resources
- 59 Ohio Environmental Protection Agency
- 60 Ohio Farm Bureau
- 62 Ohio Federation of Soil and Water Conservation Districts
- 63 Ohio Water Development Authority
- 65 Ohio Watershed Coordinator Blanchard
- 66 Ohio Watershed Coordinator Upper Maumee
- 82 Ottawa River Coalition
- 84 Paulding County Soil and Water Conservation District
- 85 Purdue University
- 86 Putnam County Soil and Water Conservation District
- 89 Shelby County Soil and Water Conservation District
- 91 St. Joseph River Watershed Initiative
- 92 Steuben County (IN) Soil and Water Conservation District
- 93 The Nature Conservancy
- 94 Toledo Metropolitan Area Coalition of Governments
- 96 University of Toledo
- 98 Upper Maumee Watershed Partnership
- 99 US Army Corps of Engineers
- 100 US Environmental Protection Agency
- 101 US Fish and Wildlife Service
- 102 US Geological Survey
- 103 Van Wert County Soil and Water Conservation District
- 106 Wells County (IN) Soil and Water Conservation District
- 107 Western Lake Erie Basin Partnership
- 108 Williams County Soil and Water Conservation District
- 109 Wood County Soil and Water Conservation District
- 110 Indiana Department of Natural Resources
- Indiana Association of Soil and Water Conservation
- 112 Districts
- 113 Project WET (Water Education for Teachers)
- 114 US Department of Agriculture
- 115 Tri-State Watershed Alliance
- 116 Indiana State Department of Agriculture
- 117 National Association of Conservation Districts
- 120 National Association of State Conservation Agencies
- 122 National Watershed Coalition
 - Michigan Department of Agriculture and Rural
- 123 Development

- 124 Ohio Soil and Water Conservation Commission
- 125 City of Lima
- 128 Ohio Office of the Governor
- 129 Ohio General Assembly
- 135 Allen County
- 136 Auglaize County
- 137 Defiance County
- 138 Fulton County
- 139 Hancock County
- 140 Hardin County
- 141 Henry County
- 142 Lucas County
- 143 Mercer County
- 144 Paulding County
- 145 Putnam County
- 146 Shelby County
- 147 Van Wert County
- 148 Williams County
- 149 Wood County
- 150 National Corn Growers Association
- 152 US Forest Service
- 153 Ohio State University
- 154 City of Perrysburg
- 155 City of New Haven
- 156 City of Hillsdale
- 157 City of Bowling Green
- 158 Town of Leo-Cedarville
- 159 Village of Paulding
- 160 Ohio State University Extension
- 161 Ohio Water Resources Center
- 162 Kent State University
- 163 St. Marys River Watershed Project
- 164 Lake Erie Center
- 165 Adams County (IN)
- 166 Allen County (IN)
- 167 Dekalb County (IN)
- 168 Noble County (IN)
- 169 Steuben County (IN)
- 170 Wells County (IN)
- 171 Hillsdale County (MI)
- 172 Lenawee County (MI)

Goodness-of-fit diagnostics

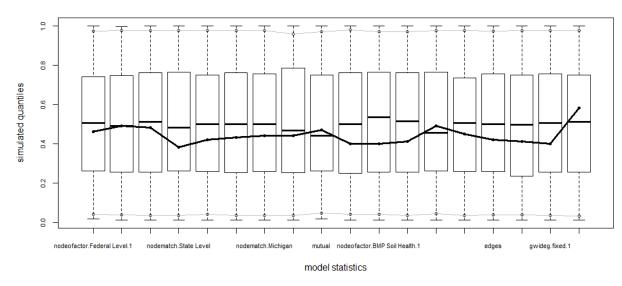


Figure A1.1. Diagnostics for Model Statistics

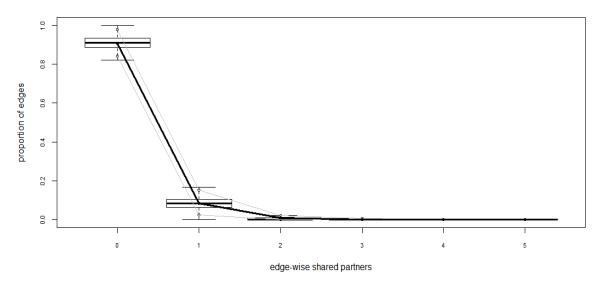


Figure A1.2 Goodness of Fit Diagnostics for Edge-Wise Shared Partners

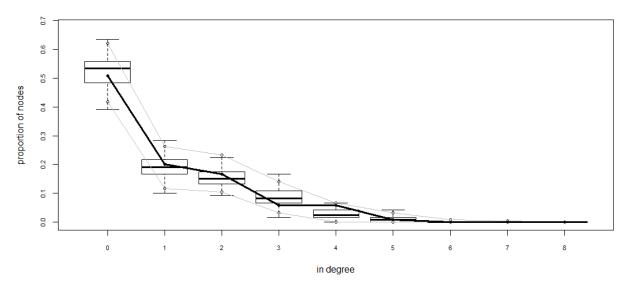


Figure A1.3. Goodness of Fit Diagnostics for Indegree Distribution

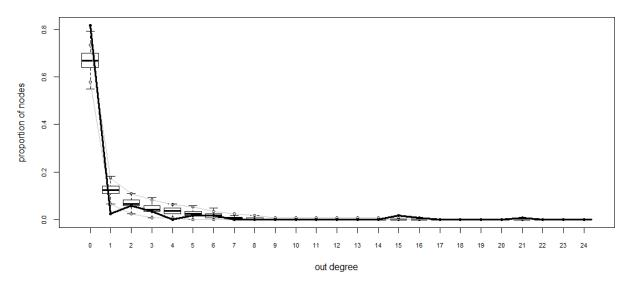


Figure A1.4. Goodness of Fit Diagnostics for Outdegree Distribution

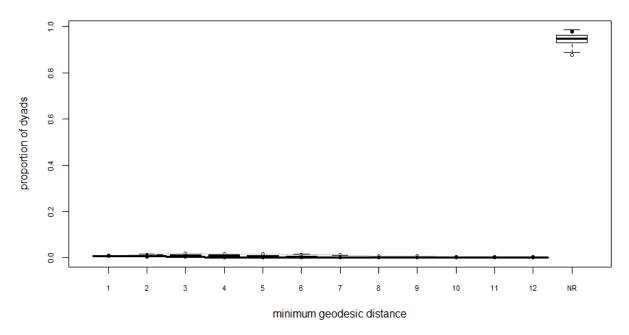



Figure A1.5. Goodness of Fit Diagnostics for Minimum Geodesic Distance






Figure A1.6. MCMC Chains for Modeled Statistics (normally distributed chains indicate proper model specification)